





Subject	GEOGRAPHY		Examiner	MRS. P. SINGH	
Date	JUNE 2019			Total marks	50
Grade	6		Duration	1 HOUR	
Session	1		Moderator	MRS M. FOURIE	
Special instructions/ 1.		1.	Read the instructions carefully		
Equipment 2.		2.	Write neatly		
		3.	Take note of the mark allocation		
		4.	Answer all questions on the Question Paper		
5. Good lu			Good luck		
	This assessment has been compiled using notes and information contained in the Tom Newby School resource material. The marking memorandum has been compiled accordingly. While alternative responses will be given due acknowledgement, the				

Nam	ne:	Surname:	Class:	
This	paper consists of 9 Questior	ns		
QUE	STION 1 (5)			
State	e whether the following state	ments are true or false . If fa	alse, correct the statemen	
1.1	The 66½° line of latitude that lies between the equator and the North Pole is the Antarctic Circle.			
1.2	Imaginary lines that run pa	rallel to the Equator are calle	ed lines of latitude.	
1.3	North, South, East and We	est are called cardinal points.		
1.4	The line of longitude which	n lies between the Equator ar	ad the North Dale is called	

1.5 The International Date Line is the 90° line of longitude.

QUES	STION 2 (6)						
Fill in	the missing words	to comple	te the se	ntences.			
2.1		m	aps shov	v how the	land ι	used to be many	years ago.
2.2		ar	nd			maps show h	now
	many planets and	stars exis	st.				
2.3	GPS stands for _						
2.4	Current events are things that are happening at the moment that are of						
2.5	maps show information about trade, where minerals						
	are found and foo	d is growr	١.				
QUES	STION 3 (4)						
Read	the entry from the	atlas inde	x and the	n answer	the qu	uestions below.	
	(A) Alouk	oian is. (E	2) Doo	. Oc. 57	(C)	E4 52 ON 175	
	(A) Aleuk	лан is. (E	B) Pac	. Oc. 57	(C)	E4 32 ON 173	
3.1	What does A tell y	ou?					
3.2	What information does B provide you with?						
3.3	What does C tell you?						
3.4	In which hemisphere is the line of latitude found?						
QUES	<u>STION 4 (</u> 7)						
Use M	lap 1 (on page 7) t	o answer	the quest	ions on c	o-ordii	nates.	
5.1	Find the following	countries	using the	e names o	of the	countries.	
	a. 10°S 15°	E					
	b. 30°N 60°E	≣					
	c. 0° 70°\	N -					
5.2	Write the co-ordin	ates for th	e followi	ng places	:		
	a. South Afric						
	b. Mexico	-					

QUESTION 5 (10)

Match the word in Column A with the meaning or phrase in Column B. Write the letter of the answer you have chosen in the spaces provided under the table.

	COLUMN A		COLUMN B
5.1	Hemisphere	a.	Things that are made from petrol.
5.2	Scale	b.	Another word for Trade.
5.3	Atlas	C.	People are paid less for work in
5.4	Camels		these countries.
5.5	Small scale maps	d.	This household product was used
5.6	China and Asia		for money long ago.
5.7	Barter	e.	Shows a small area with more
5.8	Large scale maps		details.
5.9	Petroleum products	f.	Means half circle.
5.10	Salt	g.	Collection of maps.
		h.	Method used to work our real
			distances.
		i.	Where used to transport goods in
			the desert.
		j.	Shows big areas with few small
			details.

5.1	5.2	5.3	5.4	5.5
5.6	5.7	5.8	5.9	5.10

QUESTION 6 (3)

In three good sentences summarise how mercury Extraction is used to extract the gold
from rock.

QUESTION 7 (5)

Use Map 2 (on page 6) to calculate the direct distance you would have to travel if you had to go from:

7.1	Alice spring to Singapore

7.2	Lagos to Moscow	

	
7.3	Rewrite the scale for the map as a word scale


_	ı		

QUESTION 8 (3)

8.1 Place the pictures below in the correct categories on the table provided: Write A, B or C.

Primary products, Skills and Services or Secondary products.

8.2 Say why they belong in these categories.



Primary products	Secondary products	Skills and Services
8.1	8.1	8.1
8.2	8.2	8.2

QUESTION 9: [7]

9.1	If you were given the opportunity to import an item from any country. A) What							
	item would you import? B) Give a reason for your answer. (2)							
	a)							
	b)							
9.2	Why do you think poor people are usually the ones who are exploited in the trading system? (1)							

9.3 Read the case study below and then answer the questions.

The human cost of unfair trade

The Human Rights Watch has issued a negative report on human rights abuses in the wine and fruit farming industries in the Western Cape.

Inhumane conditions

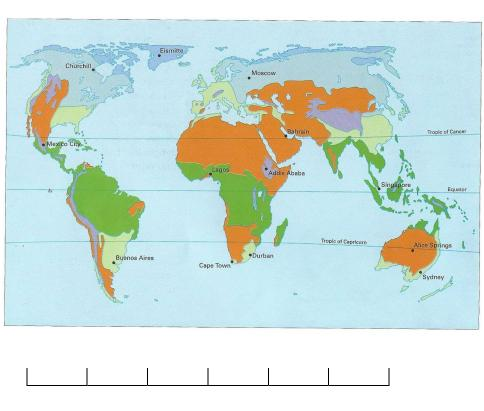
A farm worker, referred to as Isaak S, described how for over a decade he and his family have lived in a **hovel** with no **amenities** such as electricity or running water. The former pig pen does not even have appropriate shelter and coverage to protect his wife and children from the **elements**.

According to the report, when Isaak requested a better place to live he was told by his employer that other farm workers had to 'be gotten rid of' before his needs could be addressed. Ten years later, he and his family still live in the same pig stall.

In a separate case, Dino M, who works with **pesticides** every day, told how he had been given inadequate protective clothing to wear while working with the toxic chemicals. According to his **testimony**, he received only gloves and overalls which did not completely shield him from the harmful pesticides. In attempts to block the spray of chemicals he, along with other workers, covered their faces with their caps.

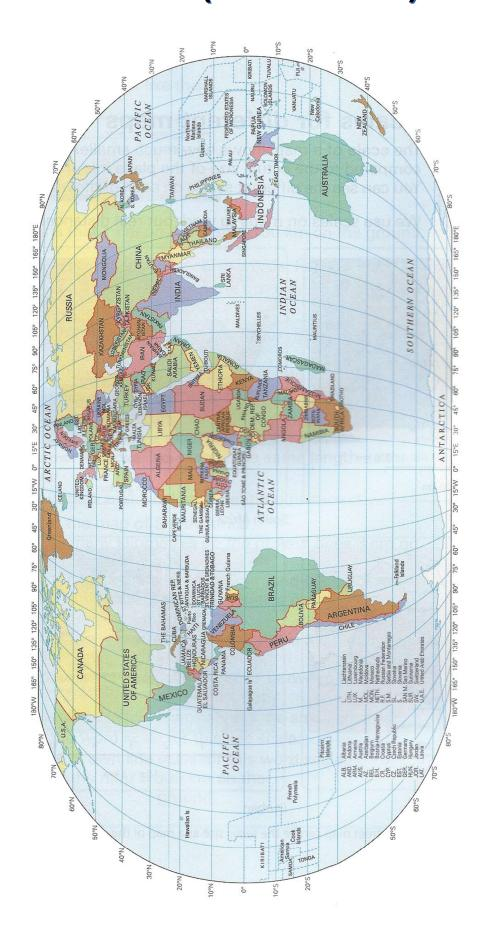
9.3.1	Do you think that Dino M was justified in his complaint? Explain your answer. (2)							
022	After reading about the conditions under which Isaak S and his family were living.							
9.3.2								
	What conclusion can you make about his employers character. (1)							
9.3.3	If you were Isaak S's employer, suggest one thing you could do to help him and his							
	family. (1)							

MAP 2 (QUESTION 7)



0km 60km 120km 180km 240km 300km 360km

MAP 1 (QUESTION 4)



Grade 6 Geography Exam June 2019 Performance Analysis (For teacher use only)

Name and Sur	:						Class:		
Question Number	1	2	3	4	5	6	7	8	9
Possible Mark	5	6	4	7	10	3	5	3	7
Learner Mark									